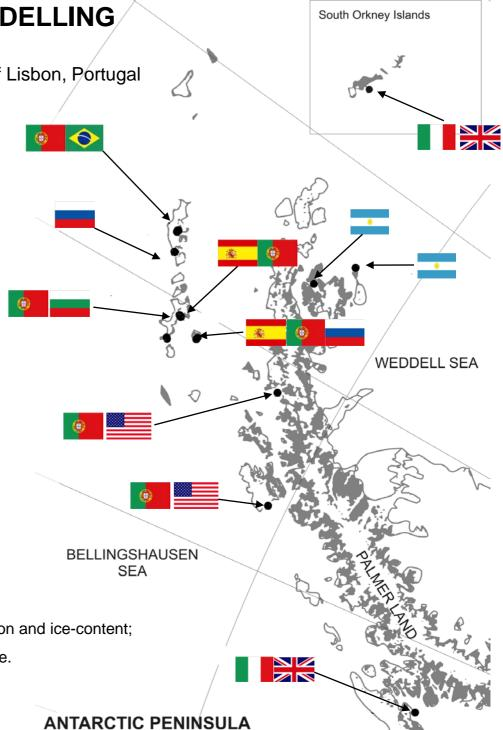
PERMAFROST MONITORING AND MODELLING

- G. Vieira, C. Mora, M. Neves, M. Oliva CEG/University of Lisbon, Portugal
- A. Correia CGE/University of Évora, Portugal
- F. Santos CGUL/University of Lisbon, Portugal
- M. Ramos University of Alcalá de Henares, Spain
- J. Bockheim University of Wisconsin-Madison, USA
- C. Schaefer Univ. Viçosa, Brasil
- A. Caselli Univ. Buenos Aires, Argentina
- C. Pimpirev Bulgarian Antarctic Institute, Bulgaria



Methods

- Permafrost and active layer monitoring (boreholes, CALM sites);
- Electrical Resistivity surveying and monitoring;
- Geomorphological mapping and monitoring;
- GIS modelling of spatial distribution of permafrost.

Objective:

- Detect the thermal state of permafrost, characterize spatial distribution and ice-content;
- Model spatial distribution and force changes following climate change.



SNOW COVER DETECTION USING SAR (Antarctic Peninsula region)


C. Mora, G. Vieira – CEG/University of Lisbon, Portugal
P. Pina – CERENA/Technical University of Lisbon, Portugal
M. Ramos – University of Alcalá de Henares, Spain
J. Bockheim – University of Wisconsin-Madison, USA
R. Jana – INACH, Chile

Methods

ERS, ENVISAT ASAR and TERRASAR-X Spotlight mode imagery
Ground truthing at permafrost monitoring sites (time-lapse cameras) and snow pit surveys.

Objective:

- Snow cover mapping and snow controls on permafrost distribution.






Image Envisat ASAR, ESA Category 1 SNOWCHANGE





GROUND DEFORMATION ASSESSMENT USING SAR INTERPHEROMETRY (South Shetlands, Antarctic Peninsula)

G. Vieira – CEG/University of Lisbon, Portugal
J. Catalão – LATTEX/University of Lisbon, Portugal
A. Kaab – University of Oslo, Norway


Methods

- DINSAR using ERS, ENVISAT and TERRASAR-X imagery
- Ground truthing at rockglacier and solifluction sites with geodetical monitoring (DGPS)

Objectives:

- Assess the accuracy of DINSAR to evaluate terrain deformation in the Maritime Antarctic environment;
- Identify areas of varying deformation rates;
- Characterize deformation of rockglaciers.







GEOECOLOGICAL MAPPING USING HIGH RESOLUTION IMAGERY (Antarctic Peninsula region)

- **G. Vieira**, C. Mora CEG/University of Lisbon, Portugal
- P. Pina CERENA/Technical University of Lisbon, Portugal
- M. Ramos University of Alcalá de Henares, Spain
- C. Schaefer Univ. Viçosa, Brazil
- J. Bockheim University of Wisconsin-Madison, USA
- A. Caselli University of Buenos Aires, Argentina




Image QuickBird, Project PERMANTAR-2

Methods

- QuickBird imagery, aerial photos.
- Ground truthing using DGPS for automatic image classification.

Objective:

- Map geoecological units in the terrain and identify controling factors.
- Evaluate permafrost and active layer conditions.
- Spatial and temporal modelling of the changing permafrost environment.





LANDSCAPE DYNAMICS USING HYPERSPECTRAL IMAGERY (Antarctic Peninsula region)

- P. Pina CERENA/Technical University of Lisbon, Portugal
- G. Vieira, C. Mora CEG/University of Lisbon, Portugal
- J. Martin-Herrero University of Vigo, Spain
- C. Schaefer Federal University of Viçosa, Spain
- R. Jana INACH, Chile

Methods

- Helicopter based hyperspectral camera (200 bands, 400-1000nm)
- QuickBird and TERRASAR-X imagery
- Ground truthing using DGPS for automatic image classification.

Objective:

- Map landscape units dynamics with a finer discrimination (different soils and rocks, lichens and mosses, snow and ice).
- Clarify roles of snow patches on erosion, sediment and nutrient trapping and redistribution, and on ground temperatures.







Image QuickBird, Project SNOWCHANGE/CRIOSSOLOS



OTHER ACTIVITIES – MAPPING POLYGONAL NETWORKS IN THE ARTIC (Adventdalen – Svalbard, 78°N)

P. Pina – CERENA/Technical University of Lisbon, Portugal
G. Vieira, C. Mora – CEG/University of Lisbon, Portugal
H. H. Christiansen – UNIS, Norway

T. Barata – University of Coimbra, Portugal

Methods

- Aerial photos (6 and 20 cm) and WorldView imagery.
- -Ground truthing using DGPS for ice-wedges validation.
- Vegetation mapping
- Soil sampling

Objective:

- Detailed geometrical and topological mapping correlated with soil (permafrost) features for understanding the processes of creation and evolution of this type of patterned ground.

- Use terrestrial networks features as analogues for comparison with polygonal terrains on Mars.



Aerial photo, Project ANAPOLIS

